AGENDA REGULAR DRAINAGE MEETING Wednesday, July 29, 2020 9:30 AM Large Conference Room

Due to Covid-19 health concerns, this meeting is open to the public via conference call only. The meeting date and time will remain the same. You may call at that time to access the hearing by following the instructions below:

To access the meeting call: 1-(312)-626-6799, when prompted enter meeting ID code: 820 7567 2007

You can also access the meeting online at:

https://us02web.zoom.us/j/82075672007

- 1. Open Meeting
- 2. Approve Agenda
- 3. Approve Minutes

Documents:

07 22 20 - DRAINAGE MINUTES.PDF

4. Approve Claims For Payment

Documents:

PAYABLES-DRAINAGE PUBLICATION 07_31_20.PDF

5. DD 26 WO 266 - Discuss W Possible Action - Repair Summary

Documents:

DD 26 WO 266 - REPAIR SUMMARY 07_22_20.PDF

DD 41 WO 299 - Discuss W Possible Action
 DD 41 - WO 299 - Chris Blome reports 3' blowout on DD 41 Main tile.

Documents:

DD 41 WO 299.PDF DD 41 WO 299 - MAP.PDF

7. DD 121 WO 295 - Discuss W Possible Action - Investigation Summary

Documents:

DD 121 WO 295 -6934.1 - INVESTIGATION SUMMARY - 07_24_2020.PDF

8. Discuss W Possible Action - Drainage Utility Permit Repair Process

Documents:

LETTER - DRG UTILITY PERMIT DRAFT.PDF

- 9. Other Business
- 10. Adjourn Meeting

REGULAR DRAINAGE MEETING Wednesday, July 22, 2020 9:30 AM

7/22/2020 - Minutes

Open Meeting

Hardin County Chairperson Lance Granzow opened the meeting. Also present were Trustee BJ Hoffman; Trustee Renee McClellan; Taylor Roll, Hardin County Engineer and Mayor of Radcliffe; April Eller, Radcliffe City Clerk; Chuck Raska, City of Radcliffe; Landowners Roger Handsaker, Paul Handsaker; Lee Gallentine of Clapsaddle-Garber Associates; Darrell Meyer, County Attorney; and Denise Smith, Drainage Clerk.

2. Approve Agenda

Motion by McClellan to approve the agenda. Second by Hoffman. All ayes. Motion carried.

3. Approve Minutes

Motion by Hoffman to approve the minutes of Drainage Meeting dated 07-15-2020. Second by McClellan. All ayes. Motion carried.

4. DD 143 - Discuss W Possible Action - Tree Removal Options

Granzow stated the Trustees would like to discuss tree removal options, and as Trustees can go in and remove trees in the right of way, but it gets expensive, we have options to go in and remove the trees and do an improvement. Granzow stated it would be nice if we could have the City go in and somehow they communicate through their public or through themselves to take the trees down and hopefully stop the growth of the trees that have to come down, the roots are continuing to grow in the tile, water is flowing but it will get completely plugged at some point. Granzow was unsure if the City of Radcliffe would like to do anything to remove trees, or if the City would like the Trustees to handle the tree removal.

Roll asked if the Trustees were just talking about the trees in the right of way. Granzow stated yes. Roll stated he is not opposed to it and asked Raska what his thoughts were. Raska stated it would be nice to know which trees were at issue and categorize them and do them in segments rather than take them all. Gallentine stated the tree inventory was in the report, and the species at issue were highlighted. Roll asked if some of the trees were out of the right of way. Gallentine stated it is within 50' of the main tile is what CGA recommends removing, and the species doesn't matter if they are out of the right of way. Granzow stated we are trying to do this in the most efficient way. Roll stated he thought they could do some of the tree removal and revisit it. Raska stated there are probably 8 to 10 trees along that route that are dead anyway and need to come down. If they are diseased or dead, they become the city's responsibility, over the landowner's anyway. Raska stated when they are in town and it is a choice if they want it removed it is landowners choice, even if it is in the right of way. Raska stated this is a different thing than we have, we don't have anything written for tile in town, so we go off the districts, and if they have to be removed, Raska is not sure if the City wants the financial responsibility of taking all the trees down either. Hoffman stated that everyone should understand if the City takes them down, the costs will be passed along to the citizens through their taxes, if the drainage district takes them down the expenses will be passed along to the citizens in assessments, so either way the taxpayers will pay for them or the landowners will pay for them. Hoffman stated if it is a big project, we may have to go out for bid on the tree removal, and the City may have to do the same. Granzow stated they may do them locally. Hoffman stated if it is over \$50,000 then it has to be sent out for bid.

Paul Handsaker stated we were tagged big time compared to a lot of people in town with our ground base in that district and we did not plant the trees, it is not our responsibility, if I were to build a new shop and tore up county tile, I could not simply say you can go fix it and pay for it. Handsaker stated we did not cause the majority of the trouble and we are going to pay all the cost. Gallentine stated he agrees but drainage code states the district shall be responsible for tree removal. Handsaker stated this is a weird situation with the tile going through town, and there may need to be exceptions made, but understand you have the code to go by, this is hard on us as landowners and this is not a great economic climate right now. Hoffman stated if Chuck had the inventory list and worked with the City Clerk, if they could send out formal notice to anyone with trees, that you can take them down yourself, otherwise, we are going to have to do a mass tree removal and it would cost much more, but someone may have connections with a friend or family member that does tree removal, it might be able to be done a lot cheaper, and save a whole lot of cost. Handsaker stated if we could identify the worst case scenario and take them a few at a time, may be the best scenario. Granzow stated he believes there should be an exception, and that exception is we are talking to the city, and if they agree to take all or some down, any progress is better than no progress, but if we come in for tree removal it is coming in at one shot. Granzow stated the exception is that by talking with the City so that we don't come in as one shot and hopefully we can save the current tile that is in there,

but we have to show some progress, if we are not showing progress we are going to have to do something. Handsaker has still not heard if this is Hiland's problem or if the problem is somewhere closer to his field that is his own problem, but if the tree roots are there we should probably pull them out. Granzow stated the problem has been addressed, no matter whose problem it is, it has been restricted, it is still a problem for the whole district, Granzow did not know if this would solve Hiland's problem, but this situation can't help it, it will become a larger problem if the trees continue to grow.

Raska, stated some of the trees we are talking about are well older than the tile, when we say that the people who planted them caused the problem, some of them have been planted, but the ones Raska saw in the area when they were televised are large, old trees. Gallentine agreed, some may predate the tile, but there is no way the maple trees are 100 years old. Raska stated that is true, some of them are not that old, but they need to go. Gallentine stated the oak and walnut trees may possibly be that old, but he is not worried about those, it is the quick growing trees, like the maple, ash, box elder and mulberry trees. Roll asked if the right of way was 66', Gallentine stated that was what the engineer's report determined, was that it was the same as the City's right of way at 66', the district does have the authority to go out of the right of way to remove trees. Granzow stated if we do have to do that, we are going to have to buy that tree, Gallentine stated there is a damage process. Granzow stated if we can get the trees cut back and improve flow that way, it may give us another 10 to 20 years out of the tile, without making it look as one person stated "a tornado going through town". Hoffman stated if we can chip away it, even if it is one tree every couple months, to show some progress, so that people can't say we are not doing our duty as well. Granzow stated no one wants to pay for it. Raska stated if we did 8 to 10 trees a year, and that would satisfy everybody, that may be possible. Roll suggested he and Raska measure which ones are in the right of way and see if any of those are on the list for the worst trees in the tile, and target those trees right away. Gallentine stated if you took down 8-10 trees a year, you would be done in a couple of years, and some may be out of the right of way, so it should not take too long. Raska stated that may alleviate the district of any liability if it shows progress. Roll stated he thought that was reasonable. Raska stated that was doable, they still have other trimming to do within their budget, but that may be the best route to go, even if we did 6, some years we may be able to do more, some years less, just depends on the year. Granzow asked if we could get a letter sent to those landowners, that this is preventive maintenance for your entire community. Hoffman stated it would be good for the municipal sewer lines as well. Granzow stated he did not want this to turn into another golf course project. Raska asked if the Trustees were still planning on lining the tile. Granzow stated let's try this tree removal and see if things improve, Hoffman agreed.

McClellan asked if it was worth taking down the trees that were dead, although they have too, but would that improve the root situation as those trees are no longer growing. Raska stated they are old and starting to lose limbs, and they are a safety hazard, we have to start there and work our way to the smaller ones, then we can pick out the ones most likely to cause problems. Hoffman stated if the City could present to the Trustees a prioritization list with a time line for removal, whether that needs to be revised to us every 6 months or every year, to document progress and that they are doing something. Raska stated for us that would have to go by safety, then the aggressive trees, then the other trees. Roll asked if CGA had a better breakdown of where the aggressive trees are located within the area, Gallentine would look, Smith can provide Roll with a copy of the report. Granzow asked if it was fair to have the City ask the Trustees to help support some of the financing of the tree removal. Raska asked if the Trustees can legally pay them for the removal. Gallentine stated it may be helpful to discuss that with the drainage attorney if it would be viewed as splitting up the project. Handsaker stated maybe it is enough to let the landowners in the district know trees will be removed and some people can help to get the job done quicker and cheaper. Hoffman suggested that a 28E agreement with the County to bring some equipment in may be an option. Raska stated hauling the tree debris is part of the costs of removal. McClellan stated perhaps some farmers in the area with tractors or trailers could assist with hauling. Roll stated we will make a map and an inventory, Raska stated we can get a priority list together and bring it back to the Trustees and Gallentine. Gallentine stated he would check and see if there is a better map available. Granzow thanked all the participants for their time.

5. DD 25 - WO 1 - Discuss W Possible Action - Change Order No. 5

Smith stated we received a change order from Contractor McDowell. Gallentine stated that Contractor McDowell is requesting another month long extension on the completion date as he has been delayed, his boring subcontractor was delayed a week or two on another project, and we are finally through with the railroad paperwork. Gallentine stated contractor is requesting extension to August 31, 2020 for completion.

Motion by McClellan to approve Change Order 5 and extension of completion time frame to August 31, 2020. Second by Hoffman. All ayes. Motion carried.

Gallentine stated he spoke with landowner Alvin Clark late last week about this project, Clark questioned why we are removing the old tile, instead of leaving it in place, Gallentine explained if we don't remove the old tile it is really hard to find the private tile connections that we need to reconnect, Clark stated he only has 2 tile in the field and has given McDowell a copy of the map of where the tile are at. Gallentine stated Clark was not worried about that, and doesn't think the mess is worth going through, so Clark has requested we leave the old tile in the field.

Hoffman motioned to leave the existing tile in place on Clark's ground in DD 25, WO 1. Second by McClellan.

Granzow stated that this would now become private tile, Gallentine agreed it is non-functioning tile because it disconnected on the railroad side and on Clark's south side it is disconnected. Granzow stated he did not want problems later with digging this tile up and assuming it is ours, Granzow requested it was noted in the minutes that the district tile left in the ground in Clark's parcel is now private tile, and no future repairs will be done on it by the District.

All ayes. Motion carried.

7. Discuss W Possible Action - IA Falls Industrial Park Site Re-Certification

Smith stated we had a request for a letter on behalf of the lowa Falls / Hardin County Industrial Rail Park site recertification, it had been discussed in the past that the site may require relocation of DD 86 tile at owner's expense and this letter states the Trustees would be willing to work with them on this should the need arise. This site would require 250 contiguous acres of land for development be available, and this would require moving the DD 86 tile at owner's expense, this letter provides this endorsement for an additional 5 years.

Motion by Hoffman to approve the industrial site re-certification letter as previously drafted. Second by McClellan. All ayes. Motion carried.

8. Discuss W Possible Action - Drainage Utility Permit Repair Process

Smith stated we had discussed drainage utility permits last week and Smith had a conversation with Gallentine on what actually happens to those permits once they are approved. Smith put together a spreadsheet in Tyler with all of the drainage utility permits that have been issued since we started with that system, and shared the spreadsheet with Gallentine, who added notes as well. Smith stated there were a total of 31 drainage utility permits issued on this list, 23 remain open, 7 are marked complete, and one was a voided permit that was entered incorrectly. Smith stated we still have quite a few of these permits open and was unsure if there is a good mechanism for follow through to make sure once we have issued the permit, and authorized the utility to do the work, that they do what they are required to do in the permit and notify us or CGA that they are actually working near DD tile.

Granzow stated we should add in the permit a time line that states it is void in 60 days or 30 days, they may have done the work and are gone, we may need to look at doing cease and desist on some of these companies that haven't done anything. Granzow continued it is not the contractor that we need to do the cease and desist on, it is the utility company, because the contractor may not ever work in our county again, or it may be both. Gallentine stated it is entirely an honor system on the utility's part to contact us when they are doing their work, and typically whoever gets the permit does not bother giving the contractor all these details, Gallentine finds that when he contacts the contractors they state they did not know they needed to contact you, whether that is true or not or an excuse Gallentine isn't sure. Gallentine stated that Aureon last year took a permit out for at least a dozen districts and only contacted CGA for two of them, it is unclear if they did their install on those other districts or not, CGA invoiced Aureon and they have still not paid CGA's invoices yet, same with IRUA, and there are some things CGA has not billed for yet. Gallentine continued that the IRUA has given the Trustees a check and said here you can use this to pay CGA.

Hoffman stated we have a drainage utility permit process, but what is the penalty if you don't follow the process. Granzow stated a cease and desist is all we can do. Hoffman asked what is the penalty if you get the permit and you don't call CGA, cease and desist. Granzow stated cease and desist, but perhaps we should require a bond or a deposit. Hoffman stated at this point if there are twelve Aureon projects in districts, if they only contacted CGA for two, that leaves 10 that they could have caused damage without us knowing, and who knows what the damages are. Hoffman stated his next question is do we send CGA out to look at those other ten sites to see what has been done, of something has been done, do we have Aureon and their contractor come back out and expose things at their cost, and CGA's expenses to verify would be at their cost, to see what they did or didn't do. Granzow asked if CGA could go onsite and how would they follow up. Hoffman asked if they could tell if there was

fresh dirt turned. Roll asked if Heart of Iowa was part of this discussion or just Aureon. Gallentine stated we have had no problems with Heart of Iowa and they have been great to work with. Gallentine stated if the utility did directional boring, it would be hard to tell if they have done any work, the most you may see is a pedestal somewhere, but we would not know if that is an old pedestal or a new one. Hoffman asked if this is a matter of sending out a letter to verify that the utility has completed all these projects, and if the utility says yes we completed these projects, then we say that since you did not have CGA on site for ten of the twelve, now we are going to require you to go back out and expose them and we want to see what work was done. Granzow stated if they have not, then they need to resubmit for a new application. McClellan stated we have had same bad instances with utilities recently that don't follow through. Hoffman stated it really does not require a much damage to cost people in that district production or livelihood, Hoffman is not ok with that. Gallentine stated as we heard from people in DD 143 that times are not easy and they don't want to spend money, and all of these districts are that way, they don't want to have to repair something they didn't cause.

Hoffman asked if we should have Smith contact Aureon if the remaining ten have been done or not and bring that back to the Trustees, and then say that these ten have had nothing done or they should be closed out, then we can come back in a week or two and get CGA involved with Aureon formally saying. Smith stated there are 23 open, some are from Aureon and some are from the IRUA.

Motion by Hoffman to have Drainage Clerk contact all businesses with outstanding utility permits to verify completion of the project and report back to the Trustees. Second by McClellan.

In additional discussion on the motion, Granzow asked if we would like to give a termination date along with the letter so that they can reapply in case they may state they will not get to the work this year. Hoffman stated the verbiage in the letter should be 14 days in which to reply and then we can move from there, and maybe on the utility process moving forward, we go from 30 days of the date of issuance to complete the project. Smith asked for clarification if the Trustees would like this letter sent only to Aureon or all of the outstanding utility permit holders. Hoffman stated all outstanding permit holders should get a letter. Gallentine stated that Aureon had 17 districts listed in open permits and CGA was only contacted on two. Smith stated many of the permits had multiple districts listed in the wording on a single permit application. Hoffman asked if this should be sent certified mail. Granzow stated it should be sent certified mail. Smith stated we have the contact information of the original requestor on the permit and that is who Smith will direct the letter to. Hoffman stated that Aureon will receive notice for all 15 districts on one letter, Smith stated that would be correct.

All ayes. Motion carried.

Granzow stated Smith also had a question on the Drainage Utility Permit Application also. Smith stated that when we approved the new language in the Drainage Utility Permit Application, Smith updated the website with the new form. Smith directed the Trustees attention to how that application form appears when viewed on the website. Smith stated when we passed the changes she understood that this would be applicable for all utilities on one document and we look at the title of the document as it appears on the website, the title is slightly misleading. If you were to click on the page and look at the application, the title reads "Hardin County Wind Turbine (CWEC) Drainage District Utility Permit Application". Smith stated if I were a natural gas, electric, or fiber optic utility provider, I may look at this and think that does not apply to me, I don't need to do this. Smith asked if we need to change the title of the document so it is a little more clear. Although the document is broken down into Section 1 for regular utilities and Section II for CWECs, perhaps we should retitle the document so it is more clear that it is applicable to all utilities. McClellan asked if we could revise the title to be more inclusive. Hoffman stated it could be revised to read all utilities, such as electric, natural gas, telephone, water, communication etc. Granzow stated yes we would like to change this and asked if we need to put a time restraint on this.

Motion by Hoffman to add a line of acknowledgement to have any approved utility permit application that work be completed within 30 days. Second by McClellan.

In additional discussion on the motion, Hoffman stated guessing for a CWEC project, they will have multiple ones, they will want more than 30 days, and have a time frame included in the development agreement. Hoffman stated he is aware that some projects may need a bigger window just because of the scale of the project. Granzow asked if it should be 30 or 60 days. Smith asked if should read work completed within 30 days unless otherwise specified and approved. Granzow stated he was fine with that, Hoffman agreed. Roll asked if the Trustees would like to combine the regular Utility Permit with the Drainage Utility permit for a joint permit. Smith stated that was up to the Trustees, Section I deals with all utilities, Section II deals with CWECS exclusively, as we look at that form anything in Section I would be trumped by Section II if you are a CWEC, and the language of the form itself covers everyone, it far simpler for Drainage to keep all utilities on one form, Roll stated perhaps his road permit requires him to look at drainage structures as well, but it could be easily done if the Drainage permit is not applicable, that could be a check box, Roll was asking they would like to keep them separate and have people fill out to permits. Granzow asked if this means having people fill out just one total form and we would both have to sign off on it.

Gallentine stated the utilities do a good job of ignoring the second form now and if we combine them they will just think it is the road permit only. Roll asked if they would rather have a separate drainage permit form. The Trustees agreed they would like to keep them separate. Hoffman would like to have the process be a one stop shopping but it is also good to have another set of eyes on it. Granzow stated if Roll would sign off on it then have the Trustees sign off on it if it is in a drainage district, Roll agreed but would also have to have the situation if they are not in a drainage district. Granzow stated let's just keep them separate.

All ayes. Motion carried.

Hoffman asked along with the permitting is there any thing else we can look at, because he does not want this to be a penalty based culture, but at some point there has to be something besides cease and desist, can we require them to to have a bond up front so we can send out our own contractor and CGA if they are not willing to go back out and look, because of the 15 from Aureon, Hoffman thinks their work will all already be done. Hoffman continued we can't wait for them to say to us wait for our contractor to get back from Arkansas to dig this up, Hoffman would rather have one of our lottery contractors to go right out and do it. Granzow asked what kind of dollar amount we would set for each crossing, \$5,000 for each crossing. Gallentine stated \$5,000 for each crossing depending on what they install, it could easily take that much, Gallentine did not think it would be more than that per crossing. Granzow stated if we spend the \$5,000, we can make them resubmit that if they did the install incorrectly. Hoffman would rather circumvent the excuses from some large corporation, it is not like calling Heart of Iowa or Radcliffe Telephone Cooperative where you get to talk to someone twelve miles away. Granzow stated in our permitting we should state with a bond required by the Trustees. Hoffman does not want this to burden the good utility operators, but if we find the utility permit has not been utilized properly, that is when the bond should come into play. Meyer stated would the penalty be then that they forfeit, in addition to any other relief, and you could seek the injunction, cease and desist and all that, but they are forfeiting that bond. Gallentine stated the whole problem, with the cease and desist is they can do what rural water does, and say fine we won't put any more lines in but the lines we already have, we are still running water through and making money off of them, so it is not really a cease and desist of the operation, just a cease and desist of future construction. Hoffman stated that only hurts people that need a new water line, which paints us as the bad guys because these guys won't let you have clean water.

Meyer asked if the Trustees would be requiring a development agreement in addition to the permit. Granzow stated the development agreement would only apply to the CWECs, this would just be for regular crossings, they are just not abiding by our permit. Hoffman stated if there are 17 outstanding districts pulled by one company and they have only had CGA come out and observe on two of the Districts, some of those permits are very old and Hoffman is guessing they went out and did the work without any observation, and felt like they could get a hand slap later for it. Granzow stated a bond up front may prevent that. Smith asked if they want the bond per district or per permit, as the utility can list multiple districts they may cross within their project on one permit. Granzow stated bond can be set by Trustees on application. Hoffman stated if a permit for Heart of Iowa comes across their desk they can say no problem, no bond required until you show us you cant be a reputable contractor, there is no need for this. Meyer stated you would have to clearly define what a default is, so if they do work without observation or whatever situation you are trying to fix, and then the default would trigger the forfeit of the bond and any other relief. Granzow stated we would have to pay CGA or someone else to verify the work they were supposed to verify. Hoffman stated if damages have been incurred, who bears the cost of this, because we can't have our lottery people move a fiber optic or a water line. Meyer stated you could have as a consequence of the default that the utility would have to pay legal fees and litigation costs. Granzow stated we are to that point.

McClellan asked if we should have Smith work with Meyer to bring those terms and conditions back to us. Hoffman stated this may pay off significant dividends by making sure facilities are not damaged and they are being well taken care of. McClellan stated Mike Richards may have an idea if other counties have similar language. Hoffman does not want to hand this off to Meyer as this is something we as Trustees can't direct Meyer to do this.

Motion by Hoffman to have Smith reach out to attorney Mike Richards to complete a disclaimer and additional terms and conditions for the Drainage Utility Permit. Second by McClellan.

In additional discussion on the motion, Granzow stated it would be great if Meyer has any additional feedback for Smith that would be great but Meyer is not obligated.

All ayes. Motion carried.

9. Other Business

DD H-F 2 WO 286. Smith received an investigation summary from CGA for this work order, which was discussed at the last joint Franklin-Hardin County meeting that without a landowner request, no improvement or upsizing would be considered, Smith has not received an actual landowner request on this work order. Smith asked if the

Trustees would like Smith to reach out to Franklin County Drainage Clerk to discuss a joint Franklin County Meeting. Smith can reach out in an email to Franklin County for their input. Hoffman stated Smith can let Franklin know what we have received and move forward if new information is brought forward.

DD 4-53 WO 153 - This would be an investigation summary done in the joint county district on a Franklin County work order, it was found to be private tile, and the summary noted a collapsed intake in the road ditch on the Hardin County side that Secondary Roads would need to be notified of to repair. Smith stated she would provide location information to Roll as he was in attendance at todays meeting.

DD 25 - Gallentine updated the Trustees that McDowell is planning on doing the jack and bore under the railroad tracks on next Tuesday.

10. Adjourn Meeting

Motion by McClellan to adjourn. Second by Hoffman. All ayes. Motion carried.



DD 160 WO 283 - Tile repair, parts, labor, equip.

McDowell & Sons Contractors

4,929.67

Total Regular Payables: 0.00

Total Stamped Warrants: 4,929.67

7/28/2020 8:36:48 AM Page 1 of 1

Drainage District:

26

Repair Summary:

- Per recommendation of investigation summary, installed new of 24" CMP surface drain with anti-seep collar.
- Repaired the existing 24" CMP surface drain, by cutting off damaged end and covering hole in pipe with engineering fabric and 3/4 concrete collar.
- Moved boulders and regraded the area so that surface water would flow to surface drains.

Contractor Time and Materials (spent while CGA was on-site):

See attached Contractor Time and Materials sheet.

Additional Actions Recommended:

- Verify with landowner that the seeding, grading, and clean-up of the area is acceptable as this was performed without CGA representative present.
- Pay landowner/tenant for the approximately 0.14 acres of crop damage to the beans that were planted.



Tabulated Contractor Time and Materials

Date	Totals	6/1/2020	6/2/2020
Workman (hrs)	38.25	23.25	15.00
Mini Excavator (hrs)	15.25	7.75	7.50
Skidloader (hrs)	15.25	7.75	7.50
Compactor (hrs)	8.50	3.50	2.00
Concrete Collars	1	1	
24" CMP Tile (ft)	40.2	20.1	20.1
Crop Damage (ac)	0.14		0.14
Anti-Seep collar (ea.)	1		1





Drainage Work Order Request For Repair Hardin County

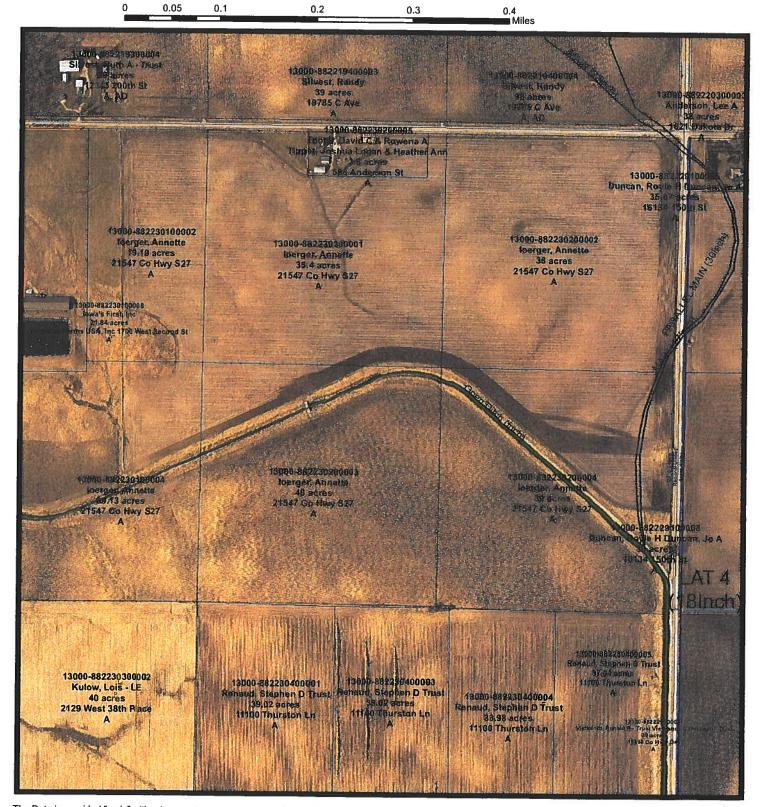
Approved:		Date:	
For Office Use Only			
		Fax (641) 939-8245	
		Eldora, IA 50627 Phone (641) 939-8111	
		1215 Edgington Ave, Suite 1	
	the second secon	Attn: Drainage Clerk	
Please reference wor	k order # and send statement for services to:	Hardin County Auditor's Office	
Repaired By:		Date:	
Repair labor, materia	als and equipment		
	the west side of C Avenue). Both the surface in aerial photography on the beacon website.		
·	washout in the north bank of the DD26 main open ditch. Said washout and surface inlet are marked with a fencepost and pvc at each. The washout is approximately 1200 feet upstream of the DD22 Main tile outlet (of which is		
Description:	DD 26 - Overland water flow is bypassing surfa	ce inlet and has created a	
Landowner(if different):	David/Annette Sweeney		
Contact Email:	jsweeney@cgaconsultants.com		
Contact Phone:	(614) 373-3131	ii .	
Requested By:	James Sweeny		
Location/GIS:			
Sec-Twp-Rge:	30-88-22 Qtr Sec: SE NE		
Drainage District:	DDs\DD 26 (51049)		
Work Order #:	WO0000266		
Date:	7/31/2019	·	



Hardin County Auditor's Office



Date: 7/31/2019






Hardin County Auditor's Office



Date: 7/31/2019




CONSTRUCTION ENGINEERING OBSERVATION REPORT	DATE:	06/01/2020
LINASUN LIKUMSTI KILITOS 7//	DAYS OF WEEK:	SMTWTFS
_50.55.12, DD#26	CHEET NO	
COUNTY, ROUTE, ROAD: 996.4 + 2 1051.7 + WEST OF	1771 W A	OF 4
LOCATION SENE 30-88 - 22 REPAIR SMASHE	LOW 603	S TO UPPER 80'S
INSTALL NEW Z4" CMP WITH ANTI SEEPCOLE		& WINDY
DESCRIPTION OF WURK AND MATERIAL USED FOR INAME, ITEM NO. AND LOCATION	EACH OPERATION, INCL	UDING CONTRACTOR/SUB
7:25 A.M. BSERVER LEFT OFFIC	E FOR JOBSITE	
8:10 A.M. OBSERVER ARRIVED ON		
DESERVER CALLED ADAM AND		
WOULD BE SETTING UP 6PS BA		
TO JOB SITE AND WOVLD BE UN	LOADING EQUIPA	MENT ON ZZOTH ST.
8 COHWY 5-27,		
8:14 AIM, AFTER THINKING ABOUT IT	MORE OBSERVER	REALIZED THAT
ADAMS CREW WAS AT DIFFERE	WT LOCATION. OB	SERVER DROVE
TO 270TH ST & COHWY 5-27 TO	MET WITH ADA	M TO MAKE SURE
WHICH ONE WAS IN WRONG LOC		
8:30 A.M. AFTER DISCUSSION, THE	E REPAIR WAS BE	KE ON NORTH SIDE
OF DRAINAGE DITCH WEST OF	AVE & SOUTH	OF ZOOTH WHERE
OBSERVER WAS THE FIRST TI		
8:45 A.M CREW WAS AT REPAIR . LO		
EQUIPMENT FOR REPAIR, OF		
ON GPS# 26008 5/8" & FROW R	ERODIN NE COR OF	FIELD DRIVE ON
NORTH SIDE OF ZOOTH ST 1299	T WEST OF & C	AVE
9:15 A.M. GPS BASE SET UP AND CHE	CKED INTO GPS#	4895 HARDIN COUNTY
GPS MONUMENT # 8016 WITH	GOOD HORIZONTAL	POSITION AND
VERTICAL POSITION SHOWING		
9:30 A.M. UBSERVER ARRIVED BACK	ON SITE PEI	RRY LEFT SITE AROUND
9:15 A.M. WITH PICK UP AN	D TRAILER TO	PICKUP 40' OF 24"CMP
& Z4" CMP BAND. CAR	SON AND ADAM	WERE AT REPAIR
LOCATION WITH CAT 299D		
SK85 CS MINIEXCAVATOR	FOR EQUIPMENT	- CREW STARTED
UNCOVERING EXISTING 24"	CMP SURFACE DR	AIN. I ADVISED
I Certify that the work described in this report was incorporate	d into this contract unless of	herwise noted.
Observer's Signature: Dean Penny	Date Prepared:	06/01/2020
Reviewed by:	Engineer ———	5-1011 20 20
]	Date Reviewed

CONSTRUCTION ENGINEERING OBSERVATION REPORT	DATE:	06/01/2020
PROJECT NUMBER: HAROIN COUNTY DO WO# 266	DAYS OF WEEK:	SOTWTFS
COUNTY, ROUTE, ROAD: \$16.4' ± 8.1051,7' ± 1051 of 15.00 to 15.00 t	SHEET NO.	2 OF 4
LOCATION: SENE 30-88-22 REPAIR SMASHEDERD OF EXISTING 24" CAMP INLET & INSTITUTE NEW 24" CAMP WITH AUTISEEP COLLAR	il sumal	Y & WINDY
DESCRIPTION OF WORK AND MATERIAL USED FOR E	ACH OPERATION, INCL	UDING CONTRACTOR/SUB
		CMP SURFACE DRAIN
DOES NOT NEED REMOVED. NEED		
END AND DO SOME THING WITH PUNG	CTURED AREA FROM (12	TOZ) (1.51 SOUTH FROM NORTH
END). ASKED LEE ABOUT EMP, HIS THOUGHTS AA	ETO CUT OR :	TRAIGHTEN MANGLED
END OF CMP'& COVERWITH F	ABRICANO CONG	RETE OVER PUNCTURED
AREA.		
9:46 A.M. PICTURE # 3617 SEE PICTU	RE FOR DETAIL	5.
9:50 AM CREW WAS PLACING _SOIL	BACK ON TOP	OF EXISTING ZY'I
CMP SURFACE DRAIN. EXPOS		
JUST SOME SMALL AMOUNT O		
ALSO STARTED TO REMOVE		
ABOUT 72' + UPSTREAM FROM.		
TO INSTALL AN ADDITIONAL AT		
ALSO STARTED TO GRADE BOTT		
DRAIN.		
10:10 A.M. OBSERVER SHOT GPS#	70500 FLZ4"EM	PINLET 1133.526
86PS# 70501 TOP Z4"CMP OUTLET		
	-2.04 TOPTOFL	1133.526-1131.694 5.337
	1131.694 FL	34,367
CREWWILL SET NEW ZY" CME	SURFACE CLOS	E TO SAME GRADE
AND ELEVATION.		
11:12 AIMI PICTURE # 3618 SEE PICT	URE FORDETH	ILS
11:30 A.M. CREW STRAIGHTENED		
END OF EXISTING 24" CM		
11:40 A.M. OBSERVER HAD FL SET		VEW 24" CMP
AND STARTED CHECK INVE		
FOR CREW TO GUT DOLL		7.02.007
I Certify that the work described in this report was incorporated	into this contract unless of	
	Date Prepared:	
Reviewed by:		06/01/2020
	Engineer	_ 8
		Date Reviewed

CONSTRUCTION ENGINEERING OBSERVATION REPORT	DATE:	06/01/2020
PROJECT NUMBER: HAROW COUNTY DO WOH'ZE	DAYS OF WEEK:	SOTWIFS
COUNTY, ROUTE, ROAD: \$5055,12 \ \ \ \ \ \ \ \ \ \ \ \ \ \ \ \ \ \ \	8.1491.44	3 OF 4
LOCATION: SENE 30-88-22 REPAIR SMASHEDER OF EXISTING 24"CAMP INLET & INST	HLL SUNN	Y & WINDY
DESCRIPTION OF WORK AND MATERIAL USED FOR		
NAME, ITEM NO. AND LOCATION 12130 P.M.	REW HAD BOTTOM	OF TRENCH
ROUGH GRADED AND CREW W	AS RUNNING OVER	BOTTOM OF TREWCH
WITH MINIEXCAVATOR BEFORE JU	MPING THEK COMP	ACTING BOTTOM
OFTREWCH.		
1:00 PM CREW STARTED JUMPING	JACK COMPACTIA	TE BOTTOM OF TRENCH
FOR NEW ZY"CMP SURFACE DRA		
1:14P.M. PLOTURE # 3619, 1:17 P.M. PICTURE #		
1:40P.M. OBSERVER SET UP PROP		
GPS # 70503 FL PROPOSED N		
LAS AT 70502 FL PROPOSED A		
1/33,53 - 1/31,69		
/34.37 ′	6K40E = 3.33 76	
2:00 P.M. OBSERUER WAS CHECKIN	WE GRADE FOR A	IEW 24" CMP
SURFACE DRAIN.		
3:59 P.M. PILTURE # 3622 SEE P	ICTURE FOR DETAIL	\$.
4:09 P.M. PILTURE # 3623 SEEPIL		
4:31 P.M. PICTURE #3624 & PICTURE # 362		PICTURE # 3626
SEE PICTURE FOR DETAILS		
4:30 PM. CREW LEFT SITE FOR		SHOT LESTRETA @
BAND & DOWNSTREAM END @ OUTLE		
GES# 70506 24" CMP OUTLET		1132,54 - 1121.55
6PS # 70507 24" cmp @ BAND F		20.05' = 6RADE 4,938%
4:40 PM. OBSERVER SHOT BEHN		
4: SOPAM, DESERVER SET CRYDE		
FL OF EXISTING 24"CMP		
5:08 P.M. PICTURE # 3629, 5:09 P.M		
5:30 P.M. PICTURE #3631 SEE PE	CTURE FORDETAL	LS
I Certify that the work described in this report was incorpora		
Observer's Signature: Dean Pennsy	Date Prepared:	06/01/2020
Reviewed by:	Engineer	
		Date Reviewed

OBSERVATION REPORT	DATE:	06/01/2020
DECENTION REPORT DO WO# 266	DAYS OF WEEK:	
PROJECT NUMBER: 5055,12 00# 26		SIMITIWITIFIS
COUNTY, ROUTE, ROAD: 936.4 ± 2 1051.7 ± WEST OF CAME 2 1538.6 ± 304TH 2 SOUTH OF COOTH ST LOCATION: SENE 30-88-22 REPAIR SMASHEDERO	SHEET NO.	OF
OF EXISTING Z9" CMP INLET & INSTA	LI SUNN	Y & WINDY
DESCRIPTION OF WORK AND MATERIAL USED FOR E		
NIAME ITEMANO AND LOCATION		
0.30 F.7%	BSERVER TORE	DOWN GPS AND LEFT SITE,
ADAM 73/4 HOURS		
CARSON 734 HOURS		
PERRY 4 HOURS 33/4 HOW	es GETTING SI	IAAIIKE
7 - 10 - 10 - 10 - 10 - 10 - 10 - 10 - 1	S GATTING ST	TELES .
CAT 2990 X HP TRACKED SKID	LOADER 73/4 HO	ours
KOLBELCO SK85CS MINIEXCAL		
JUMPING TACK COMPACIDE +	3 /2 Hour	S
2- 601B BAGS OF ALLSTA	R CONCRETE	
20'x 2.0' ENGINEER ING FA		
ZOILF ZY" CMP WITH ZY" CM	PBAND & 5B	BOLTS
I Certify that the work described in this report was incorporated	d into this contract unless ot	herwise noted.
I Certify that the work described in this report was incorporated Observer's Signature:	d into this contract unless ot Date Prepared:	
		herwise noted. 06/01/2020






PICTURE # 3617 15 LOOKING SW SHOWING END OF Z4" cmp ON

SURFACE DRAIN INCET CRUSHED FROM (7.70 Z) AND'ABOUT

1.5 BACK WITH A CUT FROM (12. TO Z) ON TOP,

BXISTIAN Z4" CMP INLET THAT





PICTURE# 3618 IS LOOKING NW SHOWING CREW REMOVING BOULDERS SET IN DRAINAGE DITCH WASHOUT AND GRADING BOTTOM OF TRENCH FOR NEW Z4"CMP SURFACE DRAIN.

PICTURE # 3619 15 LOOKING SW SHOWING CREW BACKFILLING SOIL AROUND ZY" EXISTING COMP FINET.







PICTURE # 3620 13 LOOKING SW SHOWING CREW JUMPING TACK
COMPACTINE BOTTOM OF TRENCH FOR NEW Z44 CMP SURFACE
DRAIN



PILTURE # 362 | 15 LOOKING NE SHOWING ZBAGS OF GO IB QUIKRETE

CONCRETE & 20'2 2.0' PIECE OF FABREL PLACE OVER EXISTING

HOLE TORE IN TOP OF EXISTING 29"CMP.







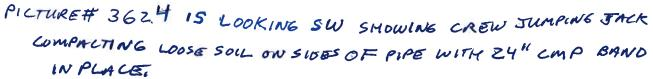


PICTURE# 36ZZ IS LOOKING NE SHOWING CREW PUSHING IN NEW "CMP
AFTER BOTTOM OF TREWCH CRUDED AND JUMPING JACK COMPACTED.

PICTURE #3623 IS LOOKING NW SHOWING 40FT OF NEW ZY" CMP
IN PLACE WITH CREW BACKFILLING LOOSESOIL AROUND
CMP. CREW IS: TAMPING WITH SHONEL SOIL UNDER HAUNCH







PICTURE # 3625 IS LOOKING SOUTH SHOWING CREW STILL BACKFILLING WITH LOOSE SOIL AND JUMPING JACK COMPACTING SOIL AROUND CMP







•

PILTURE # 3626 IS LOOKING SOUTH SHOWING SOLL COMPACTED

PICTURE # 362.7 IS LOOKING SW SHOWING BOTTOM OF FRENCH CRADED & COMPACTED WITH SOIL BACKFILLED AND COMPACTED AROUND TILE.







CAR P TOP NEW ZYM OUTLET Z.OY'TOPTO FL.





PILTURE# 3628 IS LOOKING SE AT OUTLET END OF NEW 24"

CMP OUT LET INTO DITCH. PIPE IS BACKFILL AROUND PIPE

AND STILL NEEDS MORE COMPACTING.

PICTURE # 3629 IS LOOKING SW SHOWING GRADING STAKES SET PROMPIELD TO PL EXISTENG'ZY" EMP





PILTURE # 3630 IS LOOKING SE SHOWING GRADING STAKES SET TO FL 24" CMP SURFACE DRAIN FROM FIELD

N

PILTURE # 363 | IS LOOKING SW SHOWING EXISTING ZY" CMP

SURFACE DRAIN INLET WITH STRAIGHTENED MANGLED END.

LOOKS LITTLE ROUGH. CREW HAS BACKFILL SOIL AROUND

CMP INLET BUT STILL NEEDS COMPACTED.





	FION ENGINEERING ATION REPORT	DATE:	06/02/2020
PROJECT NUMBER:	MARDIN COUNTY DO WOH 266	DAYS OF WEEK:	SMOWTFS
COUNTY, ROUTE, ROA	AD: 6505112 DO# 26 SERVE & 1538.6 1304712	SHEET NO.	OF3
DE EXIST	-88-ZZ REPAIR SAASHEDERD	LOW 70'S SUNN	TO MID 90'S & WINDY
DESCRIPTION OF WOR	K AND MATERIAL USED FOR E	ACH OPERATION, INCLU	B# 5055 DD 26. SURVEY DING CONTRACTOR/SUB
9:15 A.M. OBS	SRUER TALKED TO JA	MES ABOUT A COUL	THE THINGS ON
PROJECT			
9140 A.M. OBS	ERVER LEFT OFFICE FO	OR JOBSITE,	
10:20 A.M. 089	ERVER ARRIVED ON	SITE AND STARTE	O SETTINGUP GPS
BASE OF	USPS ZEODS SIG" & IRON	REROD IN NECOR	NER OF FIELD DRIVE
OWNORT	HSIDE OF ZOOTH ST 1299	E WEST OF ECAVE	
10:50 PM DASEN	EVER HAD GEBASE SE	TUP AND CHECK	ED INTO HAROW
GPS MON	ument #8086 (605#4	1875) WITH GOOD HO	RUZONTHE POSITION
ANOUE	RTICAL POSITION SHO	WINE CUT 0.04' TO	0.05 LWITHIN REMSON
MI OO A.M. DBSER	NER ARRIVED ON SIT	E WITH ADAM AN	ID PERRY ON
SITE	SINCE 9:00 A.M. W	ITH JUMPING JUCK	COMPRETOR, WALRELD
5× 85 C5	MINIERCHUNTUR, &	CASE TR 340TRACE	LED SKIOLDADER
ONSIT	E FOR EQUIPMENT.	CREW WAS WORKIN	16 ON GETTING ZND
24" 6	MP INPLACE AND E	XCAVATED FOR 7	D' WIDE 24" AUTISER
Coll	4R		The state of the s
11:40 A.M. CR	EW WAS WORKINGO	N PASTENING 2	SECTIONS OF
24" 6	MP WITH 24" CMP 1	BUNDAND GETTIN	16 ZY HOPE
ANTI	SEEP COLLAR INPLY	+CE.	W
12:14 pm. PICTU	RE # 3632, 12:43 PM, 1	PICTURE # 3633 & PIC	TURE # 3674 SEE PUTURE
FOR DE	TAILS,		
12:47 PMI PICTE	WE# 3635 SEE PICTU	RE FOR DETHILS.	
	RE# 3636, 1258 P.M.		SS9 P.M. PICTURE -
# 3638	SEE PLOTURE FOR DE	TAILS	
	IRE # 3640 SEE PICTU		S
2:00 PM. CREW	WAS DONE USIN	16 JUMPING TAC	K FOR COMPACTING SOU
4:30 P.M CREL	I LEFT SITE AND W	ILL FINISH GRADIN	16 AREA TOMORROW!
	ribed in this report was incorporated		
Observer's Signature:		Date Prepared:	No.
Reviewed by:	Dean Penny		06/02/2020
		Engineer	
		Į	Date Reviewed

CONSTRUCTION ENGINEERING OBSERVATION REPORT	DATE:	06/02/2020
	DAYS OF WEEK	
PROJECT NUMBER HAZOW COUNTY DO WO # 26	DATS OF WEEK	SMOWTFS
COUNTY ROLLTE ROAD 416.4' + 2 1051.7' + WOST'S	SHEET NO	_ Z OF 3
LOCATION SENE 30-88-ZZ REPHR SMASHEDEN	LOW 70	5 TO MID 90'S
LOCATION SENE 30-88-22 REPAIR SMASHEDER OF EXISTING 24" CAP WITH ANTISEEP COLL	JEC SUNN	Y & WIDDV
DESCRIPTION OF WORK AND MATERIAL USED FOR	EACH ODED ATION IN ST	OB# 5055 DD 26. SURVEY
NAME, ITEM NO. AND LOCATION	EACH OPERATION, INCL.	UDING CONTRACTOR/SUB
4:42 P.M. PICTURE # 3641 & 4:43 P.M. PL	TUDS# 3CU2 COS A	
4:44 P.M. PICTURE# 3644 & 4:45P.M.	PUT 05# 3145 5	CTURE FOR DETAILS,
4:46 P.M. PICTURE # 3646 SEE PICTUR	E FOR DETAIL O	PICTURE FOR DETAILS,
5:00 P.M. OBSERVER ADJUST SO	OME OF DEBAL D	44464
DOWN GPS AND LEFT SUT	F ORGENSO	MAGE SHOTS, TORE
SITE AFTER CREWIS	DONE FINE	ALL CHECKOVER
MAS IT SEEDED.	DUNE FINE 61	CHOING AND
	90	
QUANTITIES	- X	
ADAM 71/2 HOURS		
PERRY 71/2 HOURS		
(
KOLBELCO. SKRSCS MINIEX	CAUGETOR 74	ZHOURS
CASE TR 340 TRACKED &		HAURG
JUMPING JACK COMPACT	TAR 5 HAURS	enjours
	D. J. LONG	
20.1 LF 24" CMP		A MPA
24" HOPE ANTISEEP COLLAR CON	LY PARTIAL ON TOP	2 BANDS
I CAN OF FOAM FILL (SEAL HOPE AN	VI ISEEPCOLLAR TO Z	4" CMP SUDAS CALLS
(INFORMED CONTRACTOR IT SHOULD BE BITHMINOUS) FOR BITH	AMINOUS MATERI	AL FOR CEAL INC
TRUCK AND TRAILER TO HAUL Z	BOULDERS DEFE	175
BEAN DAMAGE DURING REPAU	R OILY ACRES	<u> </u>
Cartify that the week described		
Certify that the work described in this report was incorporate		
Observer's Signature: Reviewed by: Dean Penning Reviewed by:	Date Prepared	06/02/2020
neviewed by	Engineer	
		Date Reviewed

CONSTRUCTION ENGINEERING OBSERVATION REPORT	DATE:	06/02/2020
PROJECT NUMBER: MAROIN COUNTY DO WOHZEE	DAYS OF WEEK	SMOWTFS
COUNTY, ROUTE, ROAD: \$16.4 t 2 1051.7 twest of county a c	SHEET NO.	3 OF 3
ASSI 2411 CAR LIVER AND STA	LL SUNN	TO MID 90'S
DESCRIPTION OF WORK AND MATERIAL USED FOR ENAME, ITEM NO. AND LOCATION	EACH OPERATION, INCLU	DING CONTRACTOR/SUB
70530		
		N
70529	70525	
7052)	70524	
TODES TARGET	79,523	Alarma Addamic Account
LOWER FALLANTISED 1 550	20572	NOTE RAN THROUGH GRASS FROM FIELD BRIVE ON C A VE
24' HOPE ANTISEEP COLLAR	34.41	TO REPAIR
Z BANDS NA	13200	BEAN DAMAGE
3.		0.14Ac
Zy" Cro	N. Committee of the com	SZO .
24" Crop amp Non 70565 The	20531	
3 3		
7050 TOSON T	2	
705 4 8/ 37 To 1/32		3 113426 ms19
200	~ ~ ~ ~	13426 10819
×1 -9" (/3.		
18 chill		×
To the state of th	10500 FLENSTING	70518
	FL21133,	
OLITA 1050	75	
10710	2.04'TOPTOFL F	70532
705		L= 1131.69
40'		
		70517
Certify that the work described in this report was incorporated	I into this contract unless other	rwise noted
	Date Prepared	
Reviewed by:	Engineer	06/02/2020
		Date Reviewed





PICTURE # 3632 IS LOOKING SE SHOWING EREWINSTALLING ZNO NEW Z4" CMP WITH Z4" CMP BAND & SBOLTS.





PICTURE# 3633 IS LOOKING NW SHOWING 24" HOPE ANTISEEP COLLAR IN PLACE WITH Z BANDS AND 5 BOUTS FASTEWING LOWER ANTISEEP HOPE COLLAR ONEAST SIDE

PICTURE # 3634 IS LOOKING NE AT ZBANDS AND S BOLTS FASTENING LOWER ANTISEEP.



615# 70513 TOP HOPE ANTISEEP

GPS # 70514 TOP HOPE AWTISEEP



PICTURE# 3635 IS LOOKING NW SHOWING CREW JUMPING

JACK COMPACTING SOIL AROUND 24" HOPE ANTISEEPCOLLAR.

PICTURE # 3636 IS LOOKING EAST SHOWING CREW USING FORM FILL TO SEAL BETWEEN HOPE ANTISEEP COLLAR AND ZY! CAP SURFACE DRAIN, (SUDAS SHOWS SHOULD BE BITUMINOUS MATERIAL)










PICTURE # 3637 IS LOOKING SE SHOWING CREW USING FORM FILL
TO SEAL BETWEEN HOPE ANTISEEP COLLAR AND ZY" COMP SURFACE
ORAIN. GUORS SHOWS SHOULD BE BITUMINOUS MATERIAL!

PICTURE # 3638 SHOWING FOAM FILL USED TOSEAL VOID BETWEEN HOPE ANTISEEP COLLAR AND COMP SURPACE DRAIN

(OBSERVER INFORMED CREW THAT SUDAS CALLS FOR BITUMINOUS MATERIAL AND THIS IS WHAT CREW BROWGHT BACK)






IN

PICTURE # 3640 15 LOOKING SOUTH SHOWING BACK FILL SOIL AROUND ZY"CMP WITH CREW USING JUMPING JACK COMPACTOR TO COMPACT SOIL AROUND EMP.

PICTURE #3641 IS LOOKING SE AT 0.14 AC OF BEAN DAMAGE DURING REPAIR






PICTURE # 3643 IS LOOKING SE SHOWING ARBA AROUND
NEW 24" CMP INLET STILL WEEDING GRADED. CREW
WILL FINE GRADE TOMORROW.

PILTURE# 3644 IS LOOKING SW SHOWING AREA. AROUND
EXISTING ZY "COMPINIES STILL NEED ING GRADED.", CREW
WILL FINE GRADE TO MORROW,





PICTURE # 3645 IS LOOKING AT NEW 24" CAR OUTLET AT DRAINMEE

PICTURE # 3646 IS SHOWING ZBOULDERS THAT CREW



	TION ENGINEERING /ATION REPORT	DATE:	06/18/2020
PROJECT NUMBER:	HARDIN CONNTY DOWNTZE 5055.12 DD#26 AD: 996,4'± 2056.7'± WEST	01157555	SMTWØFS OF
LOCATION: SENE 30	AD: 996,4't 2,1051.7't WEST &CAVE & 1538.6't SOUTH OF -SOUTH OF 200771 ST -88-28 REPAIR SMASHED EN STANC 24"CMP INLET 2 WST 1"CMP WITH ANTISEEP COLL	\$1491,45 NO MID 60 ALL CL	S TO MID 80'S MOSTLY DUDY AND BREEZY
DESCRIPTION OF WOR NAME, ITEM NO. AND	LOWOUT K AND MATERIAL USED FO	DR EACH OPERATION, INC	JOB# SOSS DOZG. SURVEY LUDING CONTRACTOR/SUB
1:20 P.M. :08	SERVER ON SITE	TO CHECK OVER	CRADING AROUND
1:20 P.M. PICT 1:21 P.M. PICT 1:22 P.M. PICT PICTUL 1:24 P.M. PICT	STING SURFACE INTURE# 3831 & PICTURE TURE# 3833 & PICTURE URE# 3835, 1:23 P.M. RE# 3838 SEE PICURE# 3839, 1:25 P	RE#3832 SEE PI RE 3834 SEE PIC PICTURE#3836, PI CTURE FOR DETAIL P.M. PICTURE#38	CTURE FOR DETAILS. TURES FOR DETAILS, SETURE# 3837, &
1:30 PM OBS	ERVER LEFT SITE	E AFTER TAKIN	6 PICTURES OF
CREW SAI	S GROWING YET.	AREA BUT DION	OT SEE MUCH
Certify that the work desc Observer's Signature: Reviewed by:	ribed in this report was incorpora	uted into this contract unless of Date Prepared: Engineer	06/18/2020
			Date Reviewed

PICTURE # 3831 IS LOOKING SE SHOWLING DO WORTH BANK NEEDING DRESS UP YET

06/18/2020 13:20



NEED ING DRESSED : UP ON WEST SIDE OF NEW CMP

N

PICTURE # 3833 IS LOOKING NW SHOWING BOULDERS IN DO BANK FOR A FILLED IN , WASHOUT BETWEEN NEW AND EXISTING SURFACE DRAIN. NEEDS DRESSED UP
SURFACE DRAIN. NEEDS DRESSED UP
OUTLET





PILTURE # 3834 15: LOOKING SW AT NEW SURFACE DRAIN INLET WITH WATER STARTING TO ERODE UNDER COMP

PICTURE # 3835 IS LOOKING NW SHOWING SOIL GRADED OVER SURPACE DRAINS AND CREW SAID THEY SEEDED IT




AREA SETTLED WHERE CREW . EXCAUATED FOR SOME BETTER SOIL TO BACKFILL AROUNS URFACE DRAINS



PICTURE# 3836 IS LOOKING SW SHOWING AREA GRADED TO EXISTING SURFACE DRAIN BUT NO GRASS GROWING

PILTURE# 3837 LOOKING SOUTH AT LOWAREA WHERE CRASS NOT GROWING VERY WELL,





PICTURE # 3838 IS LOOKING SW SHOWING SOIL STARTING
TO ERODE UNDER INLET OF NEW 24" CMP INLET AND
GRASS NOT GROWING.



PICTURE # 3839 IS LOOKING NW SHOWING AREA ALONG FIELD NW OF NEW 24" CMP WHERE 6000 SOIL

WAS EXCAVATED FOR BACK FILL AROUND COMP AND BACK FILLED



AREA HAS SETTLED NOW







PICTURE # 3840 IS LOOKING NW OF NEW Z4" SURFACE

DRAIN SHOWING WORTH BANK WEEDING DRESSED UP

AND SOLL PACKED IN:

PICTURE #3841 IS LOOKING SE SHOWING DD BANK BETWEEN
EXISTING AND NEW OUTLET NEEDING DRESSED UP WITH SOIL IN WASHOUT FILLED WITH BOULDER AND ALL BOULDERS. TAMPED

BANK

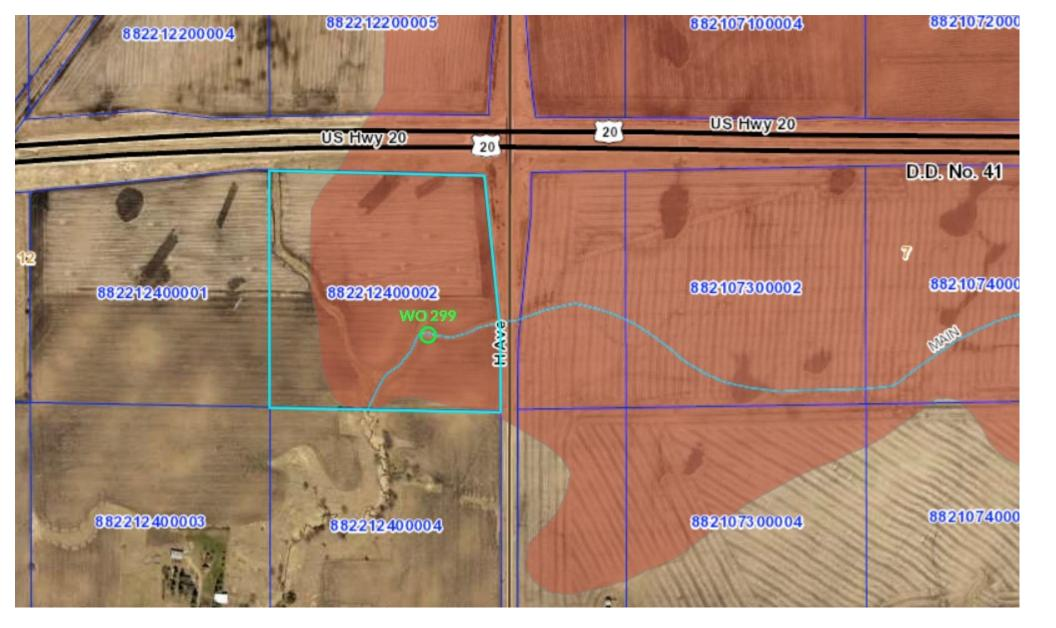


N



Drainage Work Order Request For RepairHardin County

Date:	7/24/2020			
Work Order #:	WO00000299			
Drainage District:	DDs\DD 41 (51066)			
Sec-Twp-Rge:	12-88-22	_ Qtr Sec:	NE 1/4 NE 1/4	
Location/GIS:	88-22-12-400-002			
Requested By:	Chris Blome			
Contact Phone:	(641) 751-3936			
Contact Email:				
Landowner (if different):	John Liitschwager			
Larra William (in american).	John Entsenwager			
Repair labor, material	into field, blowout is s and equipment:	in waterwa	y and is flagged.	
Repaired By:				Date:
Please reference work	corder # and send sta	tement for	services to:	Hardin County Auditor's Office Attn: Drainage Clerk 1215 Edgington Ave, Suite 1 Eldora, IA 50627 Phone (641) 939-8111 Fax (641) 939-8245
For Office Use Only				
Approved:				Date:





Drainage Work Order Request For RepairHardin County

Date:	6/3/2020			
Work Order #:	WO00000295			
Drainage District:	DDs\DD 121 (51136)			
Sec-Twp-Rge:	30-86-20	Qtr Sec:		
Location/GIS:	86-20-30-400-003			
Requested By:	Tom Gilmore			
Contact Phone:	(515) 450-1942			
Contact Email:				
Landowner (if different):				
	The same was a same a second second a same as a second	The table and the second secon		
Description:	the field on parcel #8		ed tile and water running across	
Repair labor, materia	ls and equipment			_
···				_
Repaired By:			Date:	
				_
Please reference wor	k order # and send st	atement for services to:	Hardin County Auditor's Office	
			Attn: Drainage Clerk	
			1215 Edgington Ave, Suite 1 Eldora, IA 50627	
			Phone (641) 939-8111	
			Fax (641) 939-8245	
or Office Use Only			•	
				_
Approved:			Date:	_

Drainage District:

#121

Investigation/Repair Summary:

- Tenant in the SW% SE% Section 30, Township 86 North Range 20 West reported a blowout/sinkhole, with the tile plugged, and water flowing overland as a result.
- Visual observation found a wet area on the north fenceline, multiple wet areas in the grass swale, a
 blowout/sinkhole, and water running overland to the downstream of the observed blowout/sinkhole. Also
 found exposed tile, multiple pieces of broken tile and in the in the field, and large rocks and remnants of trees
 that had been removed just downstream of the blowout/sinkhole.


Contractor Time and Materials (spent while CGA was on-site):

None recorded as only visual observation was performed.

Additional Actions Recommended:

Due to the lack of soil cover over the tile, broken pieces of tile found in the field, and recently cut trees, CGA recommends locating and CCTV inspecting the tile in both directions from the blowout/sinkhole as the observed issue may be due to a larger-scale deterioration of the Main tile's physical condition.





OBSERVATION REPORT	DATE:	6/12/20
PROJECT NUMBER: 6934.1	DAYS OF WEEK:	SMTWTFS
COUNTY, ROUTE, ROAD: DO 121 HARDIN - M	SHEET NO.	OF
LOCATION: HARDIN Co. W.O. #295		
DESCRIPTION OF WORK AND MATERIAL USED FO	— PR EACH OPERATION, INC	ELUDING CONTRACTOR/SUI
NAME, ITEM NO. AND LOCATION ELNUY, CAL	m, 80°, day Conc	SUMME
dry Bean Field		
WET AREA	X	
	y	deliki kuminya 1928 aliakus yannyi ya 1921 ili 8 Mili Makalapusa Palakushanay ka ka masani da ka
COR		
W) CRAN	Sware	
CHOOS CHOOS	λ	
IN BOTTOM		
Rumana	X	
	Formo Exposed Time &	
RUMANUS	Formo Exposed Time &	
ROMANOS	Found Exposed Time &	
RUMINING WATER CORN	Found Exposed Time &	
CORN	Found Exposed Time &	
RUMINING WATER CORN	Found Exposed Time of	
CORN		12" THE OR LARGER SWALS
CORN	Found Exposed Time of	12" THE OR LARGER SWALL
RUMINING WATER CORN CORN PROMINE PRO	330	12" THE OR LARGER SWALL
PARKED C 1/4 1/4 COR, WALKED TILE ROVER TO	330 MACHING CHANDS IN FIELD	12" THE OR LARCER SWALL THE
PARKED C 1/4 1/4 COR, WALKED TILE ROWN TO 12" + CLRY. FOUND NOISEY WATER RUNNING OUT OF	JACONING CHARDS IN FIELD GRASS SWALE TO N. SIE	12" THE OR LARCER SWALL 121.
PARKED C 1/4 1/4 COR, CUALKED TILE ROUTE TO 1/2" + CLAY. FOUND NOISEY WATER ROUTED OUT OF 1/4 ACRES. IT LOOKS LIKE TILE IS VERY SHALL	GRASS SWALE TO N. SIGNEY OR REMOVED IN SUBJECT	12" THE OR LARGER SWALL THE
PARKED C 1/4 1/4 COR, CUALKED TILE ROUTE TO 12" + CLAY. FOUND NOISEY WATER RUNDING OUT OF 40 ACRES. IT LOOKS LIKE TILE IS VERY SHALL	GRASS SWALE TO N. SIGNEY OR REMOVED IN SUBJECT	12" THE OR LARGER SWALL THE
RUMINING WHITER CORN PROCENCE PROCENCE PROCENCE PARKED C 1/4 1/4 COR, WALKED TILE ROWER FOR 12"+ CLAY. FOUND NOISEY WATER RUMINING OUT OF 140 ACRES. IT LOOKS LIKE TILE IS VERY SHAUL THE WITTER IN SWALE IS 2' CHEEP. IT HAVE NO FOR	GRASS SWALE TO N. SIGNED OR REMOVED IN SWALE EA WHY TILE COESELT RUN	THE OR LARGER SWALLS THE OR LARGER THE OR LARGER SWALLS TO CREEK
RUMINING WASTER CORN CORN PROMINE PROMINE	GRASS SWALE TO N. SIGNAL TO N.	AREA. therwise noted.
PARKED C 1/4 1/4 COR, CHALKED TILK ROWTH FOR 1/2" + CLAY. FOUND NOISBY WATER RUXBURD OUT OF 1/5 4/0 ACRES. IT LOOKS LIKE TILE IS VERY SHALLS THE WATER IN SWALE IS 2' deep. I Have No Found Certify that the work described in this report was incorpora	CHARDS IN FIELD GRASS SWALE TO N. SIGN OR REMOVED IN SWALE FOR WHY THE CONTROL UNLESS O	12" THE OR LARGER SWALLS TH. TANAL TO CREEK therwise noted.




LOOKING GE FROM THE CHAMPS ON MAIN ROUTE



Exposed THE CHARDS @ SE COR. OF GRASS SUGLE



START OF GRASS SWALE



2' DEED TRIBUCH IN SWALE TREES CUT down LAST YEAR



TREES ITUST down STREAM From Bow-our



BLOW-OUT CAN HEAR WATER

JESSICA LARA | COUNTY AUDITOR
& COMMISSIONER OF ELECTIONS

1215 EDGINGTON AVE., SUITE 1

ELDORA, IA 50627

641. 939.8108

JLARA@HARDINCOUNTYJA.GOV

July 27, 2020

Midland Power Cooperative 1005 E Lincolnway Jefferson, IA 50129

Attn: Casey Huff

RE: Hardin County Drainage District Utility Permitting Process and Conditions

To Whom It May Concern:

The Hardin County Drainage Districts and its Board of Trustees (collectively as "Trustees") have become aware of violations and failure to comply with the drainage utility permitting process lawfully established pursuant to Iowa Code Section 468.186, which states, in pertinent part, as follows:

When any person proposes to construct a pipeline, electric transmission line, communication line, underground service line, or other similar installations on, over, across, or beneath the right of way of any drainage or levee district, such person shall, before beginning construction, obtain from the drainage or levee district an easement to cross the district's right-of-way. The governing body of the district shall require such person to agree to comply with subsection 3 of this section and may, as a condition of granting such easement, attach thereto such additional conditions as they deem necessary. When the necessary easement has been obtained, such person shall construct the installation at the person's own expense and shall pay all costs of any reconstruction, relocation, modification, or reinstallation of the drainage or levee district's facility which may be necessary as a result of construction of the installation for which the easement was granted.

The Trustees have become aware of repeated violations of these mandatory obligations by a select few entities in the utility field. The failures include but are not limited to: a failure to give the Drainage District 24 hour notice of its intention to commence construction on any lands within the jurisdiction of the Drainage District, to obtain proper locates, failure to inspect tile after repairs are completed, failure to pay all costs of any reconstruction, relocation, modification, or reinstallation of the drainage or levee district's facility which may be necessary as the result of construction of the installation for which the easement was granted, and other such failures.

Having received no such notice of intent to commence construction, the Trustees have directed me to request the current status of your company's projects in drainage districts as reflected in the list of outstanding and approved Utility Permit(s) Across Drainage Districts below:

Date: 11/18/2019 Hardin County Permit #: 2019-3

Utility Type: Overhead Electrical

Drainage District Crossed: DD 150
Facilities Crossed: DD 150 Main

Description of Work: Installation of overhead 3 phase line rebuild 3.5 miles along D41. Map

74 Sections 32, 33, 34 and 35.



JESSICA LARA | COUNTY AUDITOR
& COMMISSIONER OF ELECTIONS

1215 EDGINGTON AVE., SUITE 1 ELDORA, IA 50627 641. 939.8108 JLARA@HARDINCOUNTYIA.GOV

Date: 2/28/20 Hardin County Permit #: 2020-1

Utility Type: Overhead Electrical Primary Line

Drainage District Crossed: DD 142 & Big Four

Facilities Crossed: DD 142 – Lat 4, Lat 6, Lat 3, Main & DD Big Four Main

Description of Work: Overhead line rebuild 1.5 miles along south side of 120th Map 66,

Sec 17 & 18.

Date: 02/28/2020 Hardin County Permit #: 2020-3

Utility Type: Overhead Electrical Primary Line Drainage District Crossed: DD's 38, 46, Big Four, F-H 5-75

Facilities Crossed: DD 46 Main, DD 38 Lat 7, Big Four Lat 1 & 4

Description of Work: Overhead line rebuild, 1.5 miles along east and west side of C Ave.

Map 66 Sections 04 & 10.

Date: 03/25/20 Hardin County Permit #: 2020-5

Utility Type: Overhead Electric Drainage District Crossed: DD Big Four

Facilities Crossed: DD Big Four Main & Lat 1

Description of Work: Overhead line rebuild 4 miles, Alden Township, Sections 04, 05,

06, and 08.

Date: 04/01/20 Hardin County Permit #: 2020-6

Utility Type: Overhead Electrical Distribution

Drainage District Crossed: DD's 56 & 168

Facilities Crossed: DD 56 Lat's 41, 42, 46, 47, and DD 168 Open Ditch

Description of Work: Three mile overhead line rebuild, Sherman Twp., Sections 08, 17, & 19

Date: 04/02/2020 Hardin County Permit #: 2020-7

Utility Type: Overhead Electrical Distribution
Drainage District Crossed: JDD H-H 4-122 & DD 55-2
Facilities Crossed: JDD H-H 4-122 Main

Description of Work: One mile overhead line rebuild, Sherman Twp., Section 19

Date: 04/17/20 Hardin County Permit #: 2020-8

Utility Type: Overhead Electrical Distribution
Drainage District Crossed: DD's 123, 31, 20, 26, H-H 104-222

Facilities Crossed: DD 26 Main, Lat 1, Supplemental Tile, DD 31 Main, DD 20 Main,

DD 26 Open Ditch

Description of Work: Four miles overhead line rebuild, along D41, Buckeye Twp.,

Sections 27, 28, 29, and 30.



JESSICA LARA | COUNTY AUDITOR
& COMMISSIONER OF ELECTIONS

1215 EDGINGTON AVE., SUITE 1
ELDORA, IA 50627
641. 939.8108
JLARA@HARDINCOUNTYIA. GOV

Date: 04/21/2020 Hardin County Permit #: 2020-9

Utility Type: Overhead Electrical Distribution

Drainage District Crossed: DD 106

Facilities Crossed: DD 106 Main and Lat 2

Description of Work: Two mile line rebuild along 240th St., Tipton Twp., Sections 8 & 9

Date: 05/01/2020 Hardin County Permit #: 2020-10

Utility Type: Overhead Electrical Distribution

Drainage District Crossed: DD's 32 and 3

Facilities Crossed: DD 32 Main, DD 3 Lat 1

Description of Work: Overhead line rebuild 1.5 miles along H Ave., Alden Twp.,

Sections 29 & 32

Date: 06/05/20 Hardin County Permit #: 2020-11

Utility Type: Overhead Electrical Distribution

Drainage District Crossed: DD 10 Facilities Crossed: DD 10 Main

Description of Work: Rebuilding 3 miles overhead electrical distribution, Buckeye

Twp., Sections 3, 10, 14, and 15.

A copy of the original Drainage Utility Permit Application(s) is enclosed.

Please advise of the status of this project(s), whether work is ongoing or complete. If work on this project(s) has been completed, please include completion date, a brief description of the scope of work completed and contractor or subcontractor utilized.

To continue an open dialogue with our Utility Applicants, your cooperation in this matter is appreciated. Please <u>direct your response within 14 days of receipt of this certified letter</u> to the Hardin County Drainage Clerk, Denise Smith.

To schedule a meeting with the Trustees to discuss intended future compliance, please make request to the Drainage Clerk, Mrs. Smith may be contacted at:

Denise Smith Drainage Clerk Hardin County Auditor's Office 1215 Edgington Ave., Suite 1 Eldora, Iowa 50627

Tel: 641-939-8111

Email: dsmith@hardincountyia.gov



JESSICA LARA COUNTY AUDITOR
& COMMISSIONER OF ELECTIONS

1215 EDGINGTON AVE., SUITE 1 ELDORA, IA 50627 641. 939.8108 JLARA@HARDINCOUNTYIA.GOV

The Trustees reserve any and all claims and causes of action against Midland Power Cooperative related to these matters and correspondence shall not be deemed a waiver of any rights.

Sincerely,

Denise Smith



Enclosure(s)